

















Updates: OIPI Statewide Transportation Planning

OIPI-VDOT-DRPT-MPO Quarterly Coordination Meeting

Jitender Ramchandani, OIPI Statewide Transportation Planning Manager Virginia Office of Intermodal Planning and Investment

December 14, 2021

- VTrans Policy for Development and Monitoring of the Long-term Risk & Opportunity Register (LT-ROR)
 - > VTrans Key Long-term Takeaways
 - > FY22 GAP Technical Assistance Program
- > VTrans Strategic Actions

COMPONENTS OF VTRANS

1 CTB's Vision, Guiding Principles, Goals and Objectives 2 VTrans Mid-term Needs: Identification and Prioritization

3 VTrans Long-term Risk & Opportunity Register

4 Strategic Actions (Recommendations)







IDENTIFY MEGA- & MACROTRENDS

STEP 2 >> IDENTIFY METRICS FOR CTB GOALS



ESTIMATE IMPACTS OF MACROTRENDS ON METRICS



DEVELOP VTRANS LONG-TERM RISK & OPPORTUNITY REGISTER



TRACK MACROTRENDS FOR ANNUAL REPORTING




LT-ROR STEP 1: IDENTIFY MEGA- & MACROTRENDS




LT-ROR STEP 3: IMPACTS OF MACROTRENDS ON CTB GOAL A METRIC

VEHICLE MILES TRAVELED (VMT) INDEX: ESTIMATED CHANGE IN VMT DUE TO VTRANS MACROTRENDS COMPARED TO THE 2045 BUSINESS-AS-USUAL SCENARIO



LT-ROR STEP 3: IMPACTS OF MACROTRENDS ON CTB GOAL B METRIC

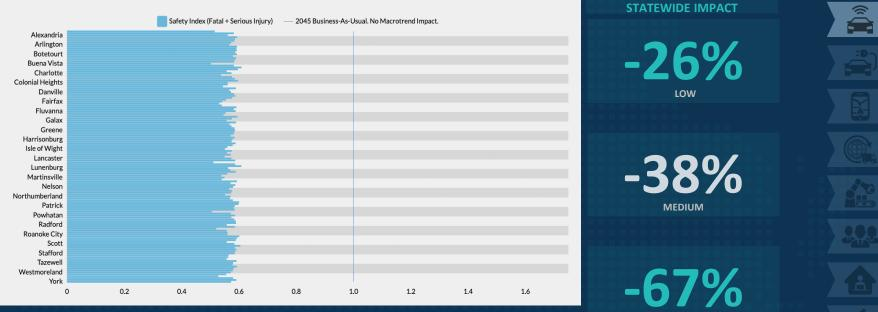
SHARED MOBILITY INDEX: ESTIMATED SWITCHABLE URBAN AUTO SOV VMT TO MICROMOBILITY + RIDESOURCING DUE TO VTRANS MACROTRENDS COMPARED TO THE 2045 BUSINESS-AS-USUAL SCENARIO



STEP THREE

LT-ROR STEP 3: IMPACTS OF MACROTRENDS ON CTB GOAL C METRIC

SAFETY INDEX: ESTIMATED CHANGE IN NUMBER OF CRASHES INVOLVING FATALITIES + SERIOUS INJURIES DUE TO VTRANS MACROTRENDS COMPARED TO THE 2045 BUSINESS-AS-USUAL SCENARIO

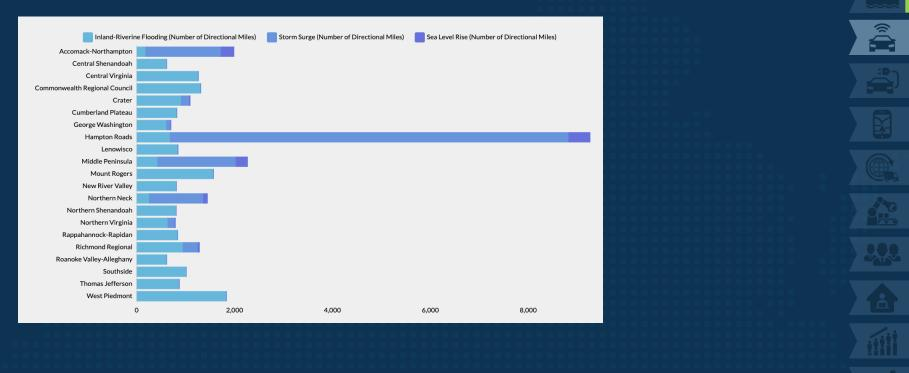




STEP THREE


LT-ROR STEP 3: IMPACTS OF MACROTRENDS ON CTB GOAL D METRIC

ROADWAYS AT RISK OF FLOODING: ESTIMATED DIRECTIONAL MILES OF ROADWAY AT RISK OF FLOODING DUE TO SEA LEVEL RISE, STORM SURGE, AND/OR INLAND/RIVERINE FLOODING IN 2045





LT-ROR STEP 3: IMPACTS OF MACROTRENDS ON CTB GOAL E METRIC






STEP THREE

LT-ROR Steps 4 and 5: RISK & OPPORTUNITY REGISTER

- Step 4: OIPI has identified 19 risks and opportunities (view them <u>here</u>)
- Step 5: CTB has directed OIPI to monitor these Mega and Macrotrends and provide annual updates.







POLICY GUIDE

Includes all policies

TECHNICAL GUIDES For practitioners I Not adopted by the CTB



Needs Identification and Prioritization

Long-term Risk & Opportunity Register



Gather jurisdiction- and region-specific impacts of VTrans Macrotrends

VTrans.org > InteractVTrans > Data Explorer

			VIRGINIA'S TRANSPORTATION	PLAN		Search for n	neetings, reports, etc.	٩	Ì						
			About 🗸 Vision + Actions 🗸	Mid-Term Plannin	ug 🗸 🛛 Long-Term PL	anning 🗸 Meeting	s + Updates 🗸 🛛 🕅	W TRANS ~							
Map Explorer	Data Explorer BET	*	VMT Index Statistic: VMT Index Year: Multiple Sc	anaria: Madium See	aler buriediction										
KPIs + Survey	Mid-term Planning Long-	term Planning	and the second sec	and the for the second first second											
Select Subject						/MT Index:	2045 Business-As-Us	ual. No Macrotrend	impact.			4			
MACROTRENDS	IMPACTS THE	ND TRACKERS	Alexandria Arlington												
VMT Index			Botetourt												
Select Chart Info			Buena Vista Charlotte						-						
		~ 0	Colonial Heights Danville												
VMT Index			Fairfax Fluvanna												
2045 ×		· *	Galax												
Medium		~ 0	Greene Harrisonburg												
Lookallation			Isle of Wight												
Jurisdiction		× 1	Lancaster Lunenburg						-						
Multiple ×			Martinsville					-							
Select Chart Type	e		Nelson Northumberland												
CLUSTERED BAR	MAP	-	Patrick						•						
			Powhatan Radford					-							
Clear	Go	N	Roanoke City												
			Scott Stafford					and the second							
			Tazewell					1.5							
			Westmoreland York												
			0	0.2	0.4	0.6	0.8	1.0	1.2	1.4	1.6				
			Source(s): Calculations based on multiple	sources. Please refe	r to the DRAFT Techn	nical Guide: Developn	ent and Monitoring of V	Trans Long-term Risk &	Opportunity Registe	z					
		_													

VIRGINIA'S TRANSPORTATION PLAN

LT-ROR: WHAT CAN MPO AND PDCs DO WITH THIS INFORMATION?

- 1. Share with your policy board members
 - Convey why this matters
- 2. Make your jurisdictions aware of it
 - Convey why this matters. This is the time to get ahead of the curve on some of the more local items.
- 3. Evaluate the extent to which your LRTPs will be impacted
- 4. Monitor the 19 identified risks and opportunities
- 5. Study and develop pilots to address the identified risks and opportunities
 - GAP-TA Program Component 2 offers resources

VTRANS STRATEGIC ACTIONS: CONTEXT AND OVERVIEW





VTRANS STRATEGIC ACTIONS: CONTEXT AND OVERVIEW

At the end of the VTrans planning process, CTB has adopted actions or recommendations that guide OIPI, VDOT, and DRPT business plans.

	ACTIONS OR RE	<u>CURRENT ONES</u>			
Year of Update	2004	2009	2013	2018	2021
Total Actions	50	19	37	12	16
Reporting Mechanism	No	No	No	Yes	Yes



VTRANS STRATEGIC ACTIONS

- Actions that address Risks & Opportunities related to Flooding Vulnerability
 - 1. Collect data (e.g., right-of-way mapping, precipitation, roadway elevation, etc.) to accurately assess flooding risks for state- and locally-maintained roadways that can be used to identify funding needs and prioritize investment.
 - 2. Develop policies, based on robust data collection and analysis, to ensure flooding risks are reflected in transportation asset life cycle and/or transportation project planning processes.
 - Collaborate with state/regional agencies to systematically identify solutions that facilitate consistent and systematic prioritization and support the allocation of state resources to address flooding risks.



- Actions that address Risks & Opportunities related to Megatrend: Technology
 - Evaluate options to gather vehicle automation and capability data for the state's registered vehicle fleet to develop a more complete and accurate assessment of risks and opportunities associated with automated vehicles.
 - Develop a roadmap for implementing foundational digital practices such as digital as-builts (DABs) and information management processes for capturing asset information for transportation infrastructure.
 - Evaluate and facilitate desirable deployment of vehicle-to-infrastructure communications along limited-access highways by the private sector.



- Actions that address Risks & Opportunities related to Megatrend: Technology
 - 7. Evaluate opportunities to provide access to the available real-time or up-to-date state transportation asset and operations data in digital formats for use by the public and industry partners to support autonomous vehicle deployment.
 - 8. Identify and develop solutions to address barriers to the installation of electric vehicle charging infrastructure by the private sector.
 - 9. Evaluate and establish sidewalk and curb management best practices for state-owned roadways and promote them for locality-owned roadways.

- Actions that address Transportation (VTrans Mid-term) Needs based on CTB Policies
 - 10. Formalize a process for comprehensive needs identification and prioritization for the § 33.2-372: Interstate Operations and Enhancement Program utilizing the transportation planning policies established by the CTB in VTrans.
 - 11. Evaluate the performance of selected construction projects from the SMART SCALE, Interstate Operations and Enhancement Program, Virginia Highway Safety Improvement Program, and DRPT's MERIT program to determine if the selected projects are providing the anticipated benefits and to support efforts to continue to improve project evaluation criteria and methods.
 - 12. Establish a regular study cycle for Project Pipeline studies, as defined in the CTB Policy for the Prioritization of VTrans Mid-term Needs adopted in March 2021, to include solutions for the most up-to-date VTrans Priority 1 and 2 locations.



- Actions that address VTrans Guiding Principles based on CTB Policies
 - 13. Evaluate the feasibility of and alternatives to a combined dashboard to monitor performance and delivery of projects and programs included in the Six-Year Improvement Program (SYIP).
 - 14. Evaluate and, if feasible, integrate the remaining application-based highway and transit capital funding programs and transit operating funding programs administered by OIPI, VDOT, and DRPT into the SMART PORTAL to provide one-stop access to state's funding programs.



- Actions that address all VTrans Long-term Risks & Opportunities
 - 15. Identify and clarify roles and responsibilities of the state transportation agencies related to emerging areas such as curb management, shared mobility, drones, etc., to ensure greater focus.
 - 16. To methodically address items in the 2021 VTrans Risk & Opportunity Register, formalize OIPI's role in supporting and advising the CTB in the conduct of CTB business and the development of a comprehensive transportation policy as required by 2.2-229.



NEXT STEPS

> OIPI will:

- Monitor long-term risks & opportunities and modify based on new data and information
- Collaborate with VDOT, DRPT, and other stakeholders to implement and monitor the VTrans Strategic Actions
- > Inform local and regional jurisdictions of available resources to ensure all stakeholders are aware





OIPI's Statewide Transportation Planning (STP) Section

) Jitender Ramchandani: jitender.Ramchandani@oipi.virginia | 804.489.4295